

National flood emergency co-ordination





FLOODFORECASTINGCENTRE

a working partnership between








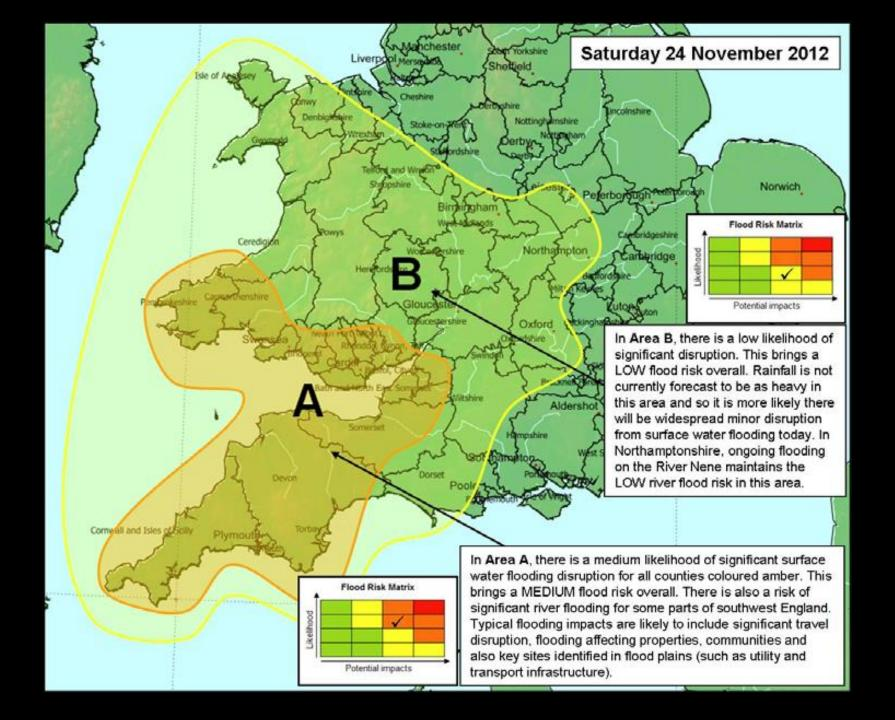
Increasing time for effective action



Saturday 24 November 2012 – weather and observations

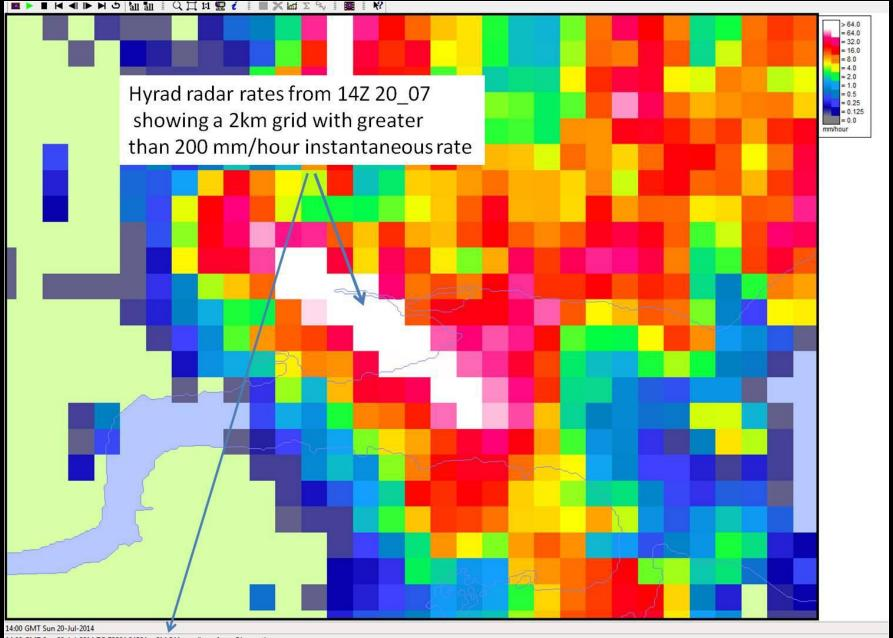
An active low brings further heavy rain and strong winds to the SW





Canvey Island 2014





Canvey Island – 20th July 2014

~100mm of rain fell from 12:40 - 17:00

Most of the rain fell from 13:30 - 14:30

Hourly accumulation of about 80mm

60-80mm is the monthly LTA for the area



Hypothetical 2007 scenario over London – impacts summary

- 1.7 million residents at risk
- 118,000 non-residential properties at risk
- Severe transport disruption

